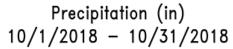
MONTH IN REVIEW FOR NORTHERN ARIZONA FOR OCTOBER 2018

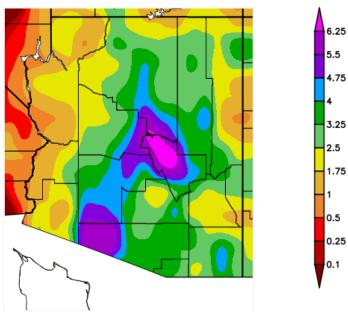
... OCTOBER TEMPERATURE AND PRECIPITATION OVERVIEW ...

October 2018 was one of the wettest Octobers on record for most locations across northern Arizona. Heavy rainfall early in the month was enhanced by the remnants of Hurricane Rosa. A trough moving in from the north a few days after the tropical remnants passed through brought another round of heavy rain and even some snow to higher elevations. Another cold trough around the middle of the month brought some higher elevation snow once again. With the increased moisture, average monthly daytime high temperatures stayed well below normal while overnight lows remained warmer than normal

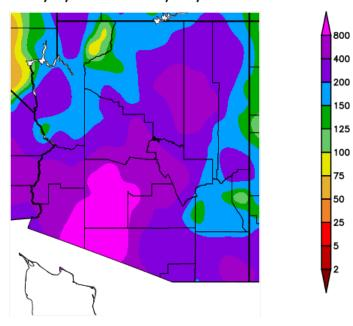
OCTOBER DATA AND DEPARTURES FROM NORMAL FOR SELECTED CITIES

	Max	Dep	Min	Dep	PCPN	Dep	PCT Normal
Flagstaff	56.7	-5.3	34.3	+2.8	4.21"	+2.55"	254 %
Winslow	67.6	-5.8	44.5	+5.2	3.39"	+2.86"	640 %
Prescott AP	67.7	-3.9	43.6	+2.1	1.97"	+1.05"	214 %
Prescott WTP	67.6	-4.1	40.0	+0.3	2.29"	+1.27"	225 %
St Johns AP	65.4	-7.6	41.1	+3.5	2.27"	+1.19"	210 %
Grand Canyon AP	58.8	-5.7	34.8	+6.4	2.17"	+0.63"	141 %
Bellemont	57.5	-5.4	31.7	+4.9	2.87"	+1.09"	161 %
Show Low AP	62.5	-5.9	41.0	+1.1	2.73"	+1.31"	192 %
Seligman	69.3	-4.6	41.3	+3.7	2.29"	+1.18"	206 %
Page Airport	65.9	-3.9	49.6	+1.4	1.77"	+0.73"	170 %
Window Rock Airport	61.5	-3.8	36.9	+5.6	1.46"	+0.41"	139 %





Percent of Normal Precipitation (%) 10/1/2018 - 10/31/2018



Generated 11/1/2018 at HPRCC using provisional data.

NOAA Regional Climate Centers

October 2018		Normal	2018 Total	-
Rainfall Rankings	Flagstaff	1.66"	4.21"	7 th Wettest
Ramiati Ramangs	Winslow	0.53"	3.39"	3 rd Wettest
1	Prescott	1.02"	2.29"	8 th Wettest
	Canyon de Chelly	0.90"	2.39"	6 th Wettest
	Payson	1.45"	6.39"	3 rd Wettest
	Show Low	1.42"	2.73"	5 th Wettest
	Saint Johns	1.02"	2.27"	2 nd Wettest
	Wupatki Nat'l Monument	0.63"	2.74"	3 rd Wettest
	Bagdad	1.12"	2.44"	10 th Wettest
	Williams	1.60"	3.82"	12th Wettest
	Seligman	1.11"	2.29"	10 th Wettest
	Blue Ridge Ranger Station	1.60"	4.40"	3 rd Wettest
	Jerome	1.26"	6.00"	2 nd Wettest
The second second	Grand Canyon Airport	1.54"	2.17"	6 th Wettest
none The staff A 7	Sunset Crater	1.13"	4.50"	3 rd Wettest
Flagstaff, AZ	Walnut Canyon Nat'l Monument	1.19"	3.46"	6 th Wettest

Additional Precipitation Reports from CO-OP Observation Stations:

Location

1 NNW Mcnary

October Precip (in.)

-0001.0	0000	, e e.e.b ()
BAGDAD		2.44
BELLEMONT WFO		2.87
BLUE RIDGE RANGER	STATION	4.40
BRIGHT ANGEL (NOR:	TH RIM)	3.85
CANYON DE CHELLY		
CHINO VALLEY		2.56
FLAGSTAFF AIRPORT	(ASOS)	4.21
GRAND CANYON AIRPO	ORT (ASOS)	2.17
GRAND CANYON EAST	ENTRANCE	3.73
GRAND CANYON VISI	TOR CENTER	3.44
JEROME		6.00
MCNARY		4.01
NATURAL BRIDGE		6.36
PAGE (ASOS)		1.77
PAYSON		6.39
PHANTOM RANCH		1.99
PRESCOTT AIRPORT	(ASOS)	1.97
PRESCOTT (CITY)		2.29
SAINT JOHNS (ASOS))	
SELIGMAN		2.29
SHOW LOW AIRPORT		2.73
SPRINGERVILLE		2.09
SUNRISE MOUNTAIN		4.70
SUNSET CRATER N.M	•	4.50
TEEC NOS POS		1.46
WALNUT CANYON N.M	•	3.46
WILLIAMS		3.82
WINDOW ROCK (ASOS)		1.46
WINSLOW AIRPORT (A	ASOS)	
WUPATKI N.M.		2.74
SIGNIFICANT WEATHER EVE	ENTS AND STORM F	REPORTS
Heavy Rainfall Enhanced	d by Remnants of	F Hurricane Rosa - October 1-3
Apache County		
13 WSW Greer	2.01 in	

1.37 in

...Coconino County...

Buzzard Ridge (W Fork Oak Ck)5.71 in Oak Creek Canyon-Slide Rock 5.19 in W Fork Oak Creek (Trailhead) 4.53 in 1 S Munds Park 4.37 in Promontory Butte 4.05 in 1 S Kachina Village 4.02 in Mountainaire 3.89 in 2 ENE Sedona 3.64 in Munds Park 3.53 in Flagstaff Airport 2.32 in Downtown Flagstaff 2.09 in 2 W Flagstaff Mall 1.91 in 2 NE Flagstaff 1.66 in Mormon Lake 1.53 in

...Gila County...

5 ENE Pine	4.03	in
Pine	3.71	in
Washington Park	3.70	in
Tonto Fish Hatchery	3.00	in
8 WSW Forest Lakes	2.36	in
4 SE Washington Park	2.25	in
Payson	2.05	in
Red Lake (10 ENE Young)	1.88	in
Gisela	1.60	in
Young	1.39	in

...Navajo County...

8	NNW	Cibecue	1.51	in
3	WNW	Mcnary	1.24	in

...Yavapai County...

•		
Towers Mtn (2 NW Crown King)	6.07	in
Crown King	5.18	in
Cordes Lakes	4.81	in
Humbug Creek	5.24	in
2 SSE Cordes Junction	4.19	in
Sunset Point	4.06	in
1 WSW Sedona	3.06	in
Jerome	3.06	in
Clarkdale (west side)	3.00	in
Sedona Airport	2.83	in
Rock Springs	2.78	in
Cherry	2.66	in
1 SSE Camp Verde	2.07	in
Cottonwood	1.87	in
4 S Yarnell	1.60	in
3 ESE Prescott	1.43	in
Wilhoit	1.43	in
Prescott 0.8 S	1.35	in
2 SE Dewey-Humboldt	1.35	in
3 SE Prescott	1.21	in
Cornville	1.20	in

...SNOWFALL REPORTS FROM SUNDAY OCTOBER 7TH...

Location	Amount
Arizona Snowbowl (9200 FT)	6.0 in
1 WSW Arizona Snowbowl	4.5 in
2 E Clints Well	3.0 in
2 N Parks	3.0 in
1 E Forest Lakes	2.0 in
2 SW Williams	2.0 in
3 WNW Show Low	2.0 in
6 SE Shumway	1.0 in

Kachina Village 1.0 in
Bellemont (NWS Flagstaff) 1.0 in
3 N Mcnary 1.0 in
Flagstaff Airport 0.7 in

... SNOWFALL REPORTS FROM TUESDAY OCTOBER 16TH...

...Apache County...

Vernon 2.3 in

...Coconino County...

Forest Lakes 6.0 in

Cosnino 3.0 in

Flagstaff Mall 3.0 in

Clints Well 2.2 in

Near Flagstaff Airport 2.0 in

Doney Park 2.0 in

Tuba City 1.0 in

...Navajo County...

Pinetop-Lakeside 4.0 in
Heber-Overgaard 4.0 in
Linden 3.0 in
Show Low 3.0 in
Snowflake 1.0 in

...OCTOBER SEVERE WEATHER AND FLOODING REPORTS...

0615 PM HAIL MORMON LAKE

10/30/2018 E0.25 INCH COCONINO AZ FIRE DEPT/RESCUE

MORMON LAKE FIRE DISTRICT OFFICIALS REPORTED AT LEAST THREE-QUARTERS OF AN INCH OF HAIL ON THE ROADWAYS IN THE MORMON LAKE AREA.

0632 PM TSTM WND GST LUPTON

10/30/2018 M58 MPH APACHE AZ DEPT OF HIGHWAYS

0603 PM FLASH FLOOD 2 SSE JAKES CORNER

10/23/2018 GILA AZ MESONET

A STREAM GAUGE ON TONTO CREEK MEASURED A PEAK STAGE OF 6.14 FEET AT 6:03 PM MST. THIS IS ABOUT A 4.5 FOOT RISE IN WATER LEVEL.

0253 PM HAIL PARKS

10/23/2018 E0.25 INCH COCONINO AZ TRAINED SPOTTER

PEA SIZE HAIL COVERED GROUND TO DEPTH OF ONE INCH.

0122 PM FUNNEL CLOUD 7 WNW PARKS

10/23/2018 COCONINO AZ TRAINED SPOTTER

SPOTTER AT I-40 AND DEER FARM RD SPOTTED A FUNNEL CLOUD APPROXIMATELY 2 MILES NORTH OF THEIR LOCATION. REPORT WITH PHOTOS VIA NWS FLAGSTAFF FACEBOOK.

0211 PM TORNADO 3 ESE RIMMY JIMS

10/21/2018 COCONINO AZ LAW ENFORCEMENT

2 AZ DPS UNITS REPORT LAND SPOUT TORNADO NEAR MILE MARKER 235 ON I-40.

O455 PM FUNNEL CLOUD 15 NW WICKENBURG 10/14/2018 YAVAPAI AZ TRAINED SPOTTER

0750 PM FLASH FLOOD 5 NE BLACK CANYON CITY 10/13/2018 YAVAPAI AZ OTHER FEDERAL

6.4 FOOT RISE ON THE AGUA FRIA RIVER NORTHEAST OF BLACK CANYON CITY.

0400 PM FLASH FLOOD 1 NW LEES FERRY

10/11/2018 COCONINO AZ OTHER FEDERAL

PARIA RIVER AT LEES FERRY RECORDED A 2.9 FOOT RISE.

0545 PM FLASH FLOOD 7 NNW SUPAI

10/06/2018 COCONINO AZ OTHER FEDERAL

STREAM GAUGE ON HAVASU CREEK NEAR COLORADO RIVER ROSE 2 FT.

0430 PM FLASH FLOOD SUPAI

10/06/2018 COCONINO AZ LAW ENFORCEMENT

SUPAI POLICE REPORT 3 FT RISE IN HAVASU CREEK.

0545 PM FLASH FLOOD CENTRAL AVE OF MAYER

10/02/2018 YAVAPAI AZ PUBLIC

PUBLIC REPORT OF GREATER THAN TWO FEET OF WATER FLOWED THROUGH BIG BUG CREEK. THIS EVENT WAS DUE TO MODERATE DAYTIME AND HEAVY EVENING RAINFALL IN AND AROUND MAYER. THE FLOW LASTED FROM MID-AFTERNOON UNTIL AT LEAST AFTER 6:15 PM.

1050 PM FLASH FLOOD OAK CREEK 3 N SLIDE ROCK 10/02/2018 COCONINO AZ OFFICIAL NWS OBS

THE WEST FORK-SEDONA RIVER GAUGE ON OAK CREEK RECORDED A CREST OF 3.64 FEET AT 10:50 PM MST DUE TO MODERATE DAYTIME AND HEAVY OVERNIGHT RAINFALL AROUND SLIDE ROCK STATE PARK AND NORTH TOWARDS KACHINA VILLAGE. THIS IS APPROXIMATELY 3.05 FEET HIGHER RECORDED FLOW HEIGHT COMPARED TO BEFORE THE RAINFALL.

O215 AM FLASH FLOOD OAK CREEK NEAR PAGE SPR 10/03/2018 YAVAPAI AZ OFFICIAL NWS OBS

THE PAGE SPRINGS RIVER GAUGE ON OAK CREEK RECORDED A CREST OF 9.88 FEET AT 2:15 AM MST DUE TO MODERATE DAYTIME AND HEAVY OVERNIGHT RAINFALL. THIS CREST IS APPROXIMATELY 7.78 FEET ABOVE THE FLOW HEIGHT RECORDED BEFORE THE STORM RAINFALL.

1200 AM FLASH FLOOD DRY CREEK 5 WSW SEDONA

10/03/2018 YAVAPAI AZ OFFICIAL NWS OBS

THE DRY CREEK RIVER GAUGE RECORDED A CREST OF 6.98 FEET AT 12:00 AM MST DUE TO MODERATE DAYTIME AND HEAVY OVERNIGHT RAINFALL. THIS CREST IS APPROXIMATELY 5.07 FEET ABOVE THE NORMAL FLOW HEIGHT AT THAT GAUGE.

O145 AM FLASH FLOOD OAK CREEK 1 NE SEDONA 10/03/2018 COCONINO AZ OFFICIAL NWS OBS

THE SEDONA - OAK CREEK RIVER GAUGE RECORDED A CREST OF 7.24 FEET AT 1:45 AM MST DUE TO MODERATE DAYTIME AND HEAVY OVERNIGHT RAINFALL AROUND SEDONA AND NORTH TOWARDS FLAGSTAFF. THIS CREST IS APPROXIMATELY 4.87 FEET ABOVE THE AVERAGE FLOW HEIGHT AT THAT GAUGE.

0230 AM FLASH FLOOD KACHINA VILLAGE

10/03/2018 COCONINO AZ OFFICIAL NWS OBS

PUMPHOUSE WASH CRESTED AT 2.92 FEET ABOVE THE NORMAL RECORDED WASH LEVELS DUE TO MODERATE DAYTIME AND HEAVY OVERNIGHT RAINFALL AT AND AROUND KACHINA VILLAGE.

0921 PM FLASH FLOOD DOWNTOWN FLAGSTAFF

10/02/2018 COCONINO AZ PUBLIC

PHOTO FROM THE PUBLIC OF A CAR IN A DIP IN THE ROAD WITH WATER UP TO THE DOOR HANDLES. SHE TOOK THE PHOTO AT 9:21 IN SOUTHSIDE FLG; ITS THAT DIP ON S LEROUX THAT MOST FREQUENTLY FLOODS, JUST BY THE INTERSECTION WITH W COTTAGE.

1145 AM FLASH FLOOD 4 ESE CORDES JUNCTION 10/02/2018 YAVAPAI AZ OTHER FEDERAL

USGS STREAM GAUGE ALONG AGUA FRIA RIVER EAST OF CORDES JUNCTION RECORDED A RISE OF ABOUT 3.5 FEET IN THREE HOURS.

1120 AM FLASH FLOOD 2 NNW BLACK CANYON CITY

10/02/2018 YAVAPAI AZ PUBLIC

RISE OF 3 FEET IN ABOUT TWO HOURS ALONG BLACK CANYON CREEK AT THE LOW WATER CROSSING OVER MAREN AVENUE IN BLACK CANYON CITY. RECORDED BY YCFCD STREAM GAUGE.