Climate Review for the month of June 2015

Presented by:

National Weather Service Newport/Morehead City

Summary

The big story for eastern North Carolina in June was the persistent heat and humidity over the last half of the month. After not issuing a Heat Advisory for the past 2 summers, numerous Heat Advisories were issued as a strong subtropical ridge remain anchored across the southern half of the United States for most of the last half of the month. At Newport, it was the third warmest June on record following those of 1998 and 2010. Numerous record high temperatures were established throughout eastern North Carolina during the month. Rainfall varied widely with the heaviest amounts across the central Coastal Plains with lighter amounts near the coast.

Average Temperatures within our CWA in June 2015

	Avg_ Max	Avg_Max Normal	Avg_ Min	Avg_Min Normal
Beaufort	85.2	81.5	73.8	70.0
Cape Hatteras	84.9	81.0	73.2	69.3
New Bern	90.1	86.8	71.0	67.5
Greenville	90.9	87.2	69.8	66.7
Williamston	89.1	85.8	69.7	65.0
Plymouth	89.3	87.1	69.8	66.2
Bayboro	87.8	86.2	68.9	67.5
,	07.0	00.2	00.5	07.3

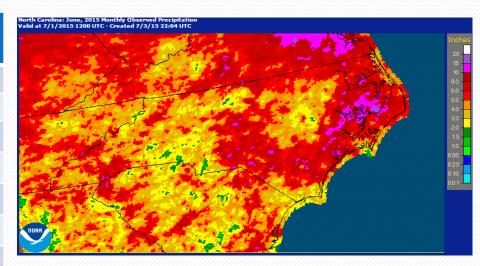
Average temperatures were well above normal values for June.

Max and Min Temperature within our CWA in June 2015.

	MAX	MIN
Beaufort	94	61
Cape Hatteras		
cape Hatteras	93	59
New Bern	100	58
Greenville	100	58
Williamston	99	58
Plymouth	99	55
Bayboro	97	55

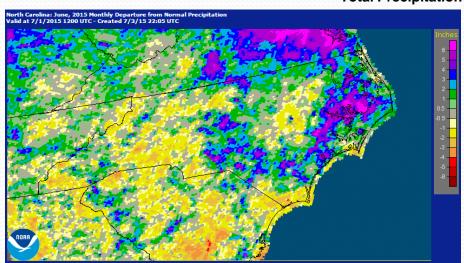
June 2015 Rain versus Climate Normal

	Precipitation (inches)	Normal	Differences
Beaufort	3.19	4.64	-1.45
Cape Hatteras	5.73	4.03	1.74
New Bern	7.78	4.59	3.19
Greenville	3.58	4.31	-0.73
Williamston	4.64	4.71	-0.07
Plymouth	6.79	5.19	1.60
Bayboro	5.68	5.18	0.50

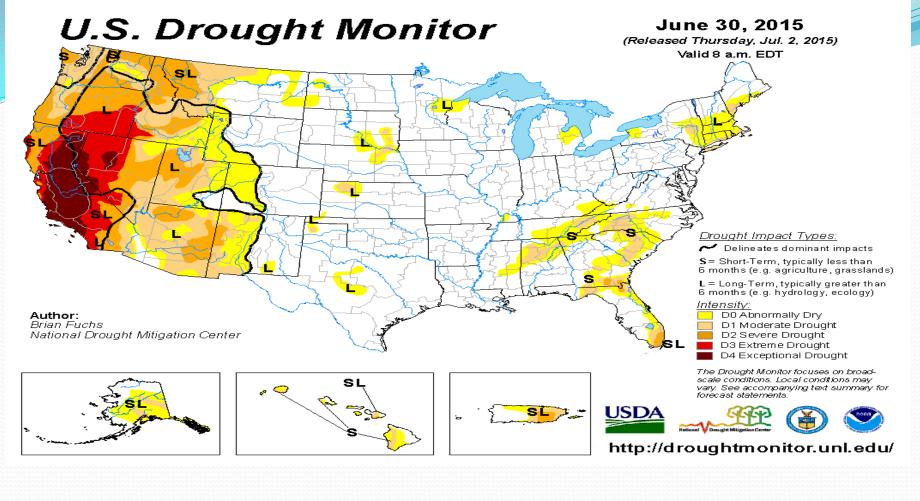


Total Precipitation

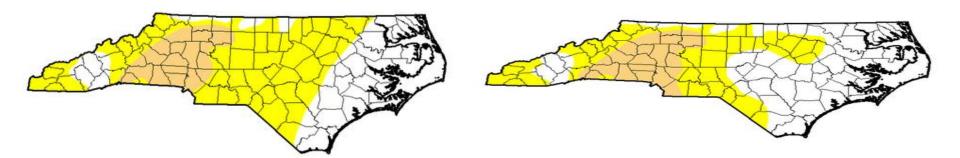
June 2015 precipitation varied widely across the region, ranging from around 3 inches along the south coast, to almost 8 inches over portions of the central Coastal Plains.

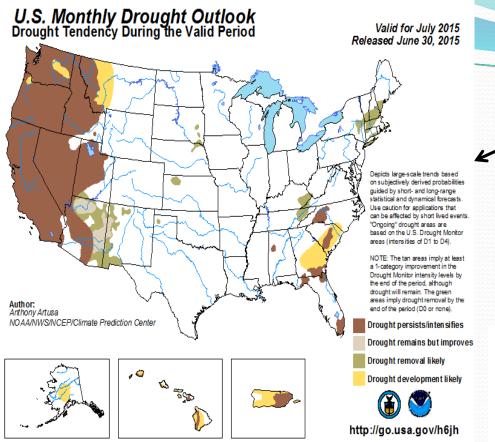


Departure from Normal









Seasonal Drought Outlook

Monthly Drought Outlook

