

We've updated a few of our web-based products in time for the winter season!

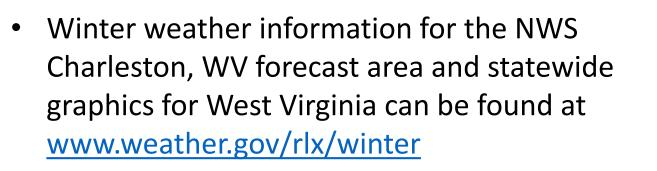


- Winter Weather Forecast pages
- Winter Storm Severity Index
- Graphical Hazardous Weather Outlook



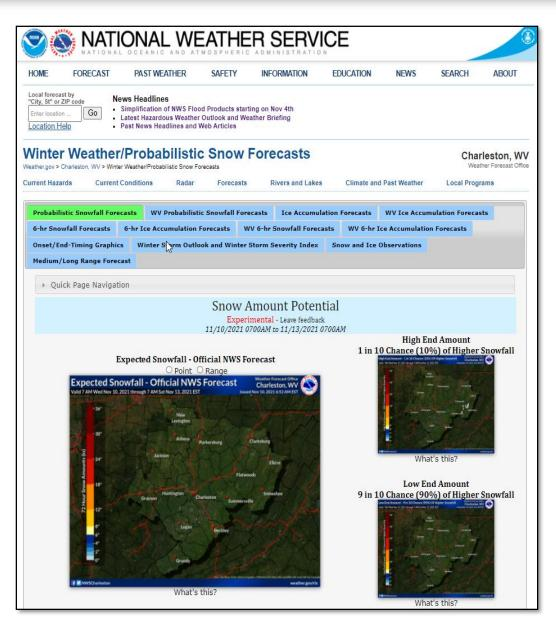


Comprehensive winter weather forecast information can be found by looking for the icon on you local NWS office's webpage.









- These pages contain a vast array of winter storm related forecast information including amounts, potential extremes, timing and impacts.
- Menu/tabs have been streamlined so they are the same no matter which NWS office you are looking at.
- Graphics packages are new this year
- Statewide graphics for snow and ice accumulation are available!
 - WV- <u>www.weather.gov/rlx/winter</u>
 - OH- <u>www.weather.gov/iln/winter</u>
 - KY- <u>www.weather.gov/lmk/winter</u>
 - VA- <u>www.weather.gov/akq/winter</u>





www.wpc.ncep.noaa.gov/wwd/wssi/wssi.php?id=RLX

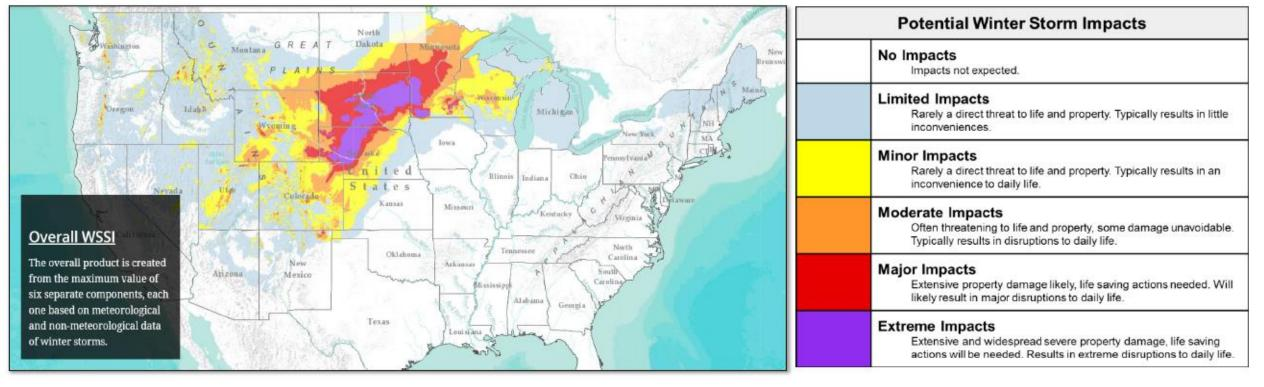
- Provides winter storm impact information out to 72 hours, with a new Experimental Day 4 and new 6-hour • visualization option.
- Includes meteorological and non-meteorological factors •
 - Snow Load (weight of snow)
 - Snow Amount

Ground Blizzard

Flash Freeze (during and after precipitation)

Ice Accumulation •

Blowing Snow







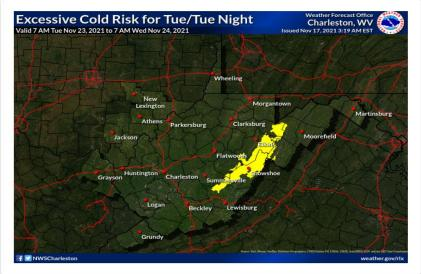
Revamped Graphical Hazardous Weather
Outlook can be found by looking for the
icon on you local NWS office's webpage.

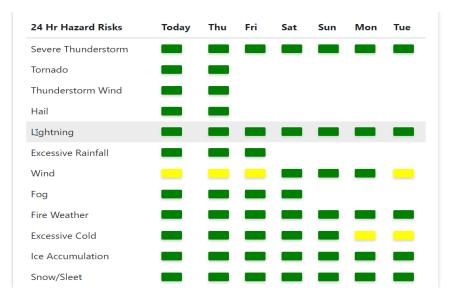


Searchical Hazardous Weather Outlook

Experimental Graphical Hazardous Weather Outlook







- Quick way to get briefed on what weather hazards are in the forecast over the next week
- Change the hazard graphic map by clicking on the "chicklet" icon in the hazard matrix.
- Includes statewide graphics by changing the "Select Zoom Area" dropdown
 - WV- <u>www.weather.gov/erh/ghwo?wfo=rlx</u>
 - OH- <u>www.weather.gov/erh/ghwo?wfo=iln</u>
 - VA- not available yet
 - KY- not available yet
- More mobile friendly architecture.